RICE UNIVERSITY

DISPLACEMENT ECOLOGIES

by

Brantley Frederick Highfill

A THESIS SUBMITTED IN PARTIAL FULFILMENT OF THE REQUIREMENTS FOR THE DEGREE

Master of Architecture

APPROVED, THESIS COMMITTEE:

nge

Neyran Turan, Assistant Professor, Director Architecture

Albert Pope, Gus Sessions Wortham Professor Architecture

FJabbl

Fares el-Dahdah, Associate Professor Architecture

HOUSTON, TEXAS MAY 2011

ABSTRACT

DISPLACEMENT ECOLOGIES

by

BRANTLEY FREDERICK HIGHFILL

This thesis defines displacement as the occupation of infrastructural voids for collective use. By calibrating patterns of appropriation, I propose displacement as a formal strategy for leveraging issues of demand.

The discipline of architecture is becoming arguably subsumed by "sustainability" - an agenda which responds to demand with increased efficiency. Instead, this thesis ask how might systems of efficiency be leveraged for new modes of collectivity?

Specifically, this project re-appropriates growing energy needs by proposing a pumped storage facility in Las Palmas, Gran Canaria. Current technologies accommodate the storage of energy through the physical displacement of water: a spatial exchange that I leverage to increase the city's collective space.

Displacement reorganizes mass:void relationships. What if we design all voids? The Void:Void condition is a matrix of containers - some filled with people and others with water. Adjusting to changing energy and programmatic demands, displacement occurs as one void appropriates another.

ACKNOWLEDGEMENTS


To Neyran, for endless enthusiasm. To LM // JA // AM // ZC // JB // MT // CA // CS. To the professors and peers who challenged me. To the wedge, for constant inspiration and support. To Susan Smith, who knew I would write this before I did. To my parents. To Keaton, Sawyer and Mckenzie. To Kay. And to Brantley Edwards.

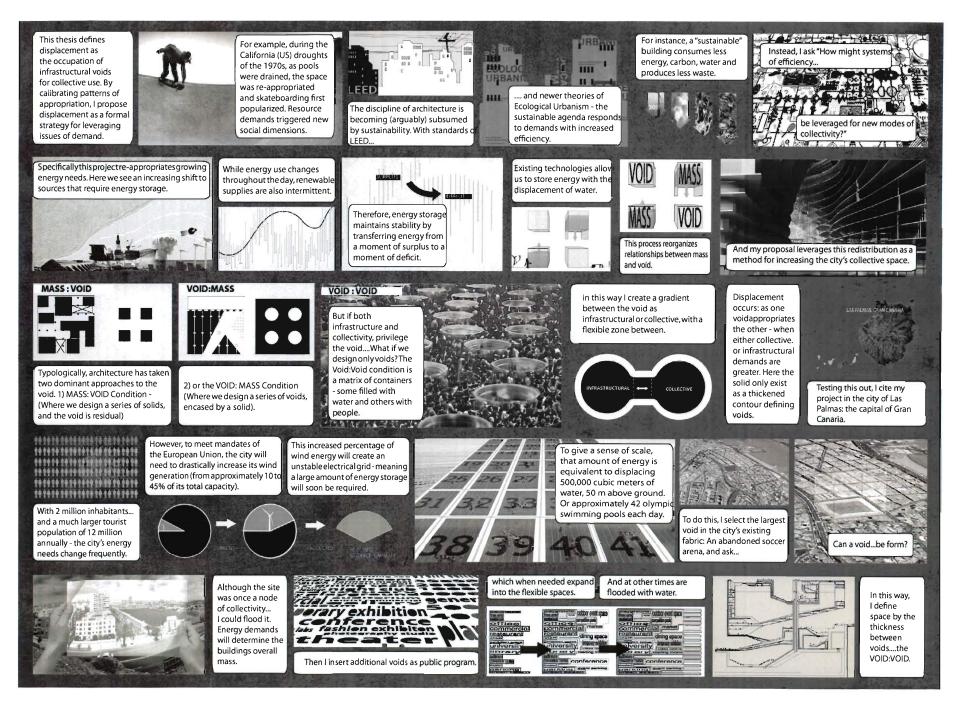
CONTENTS

1.0	PREFACE /	///////////////////////////////////////	///////////////////////////////////////	//
-----	-----------	---	---	----

Rather than asking what Architecture can learn from ecology....this thesis ask: what can ecology learn from architecture?

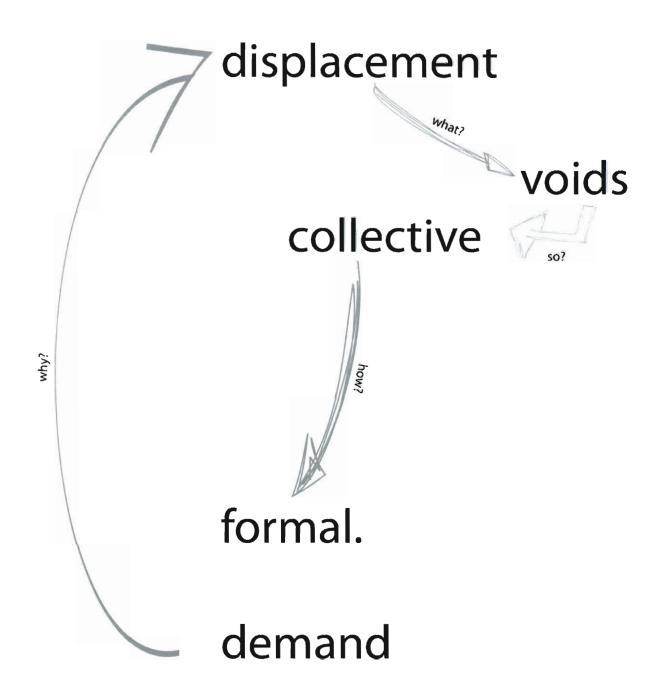








SUMMARY

This thesis defines displacement as the occupation of infrastructural voids for collective use. By calibrating patterns of appropriation, I propose displacement as a formal strategy for leveraging issues of demand.







Forexample, during the California (US) droughts of the 1970s, as pools were drained, the space was re-appropriated and skateboarding first popularized. In this case, resource demands triggered new social dimensions.



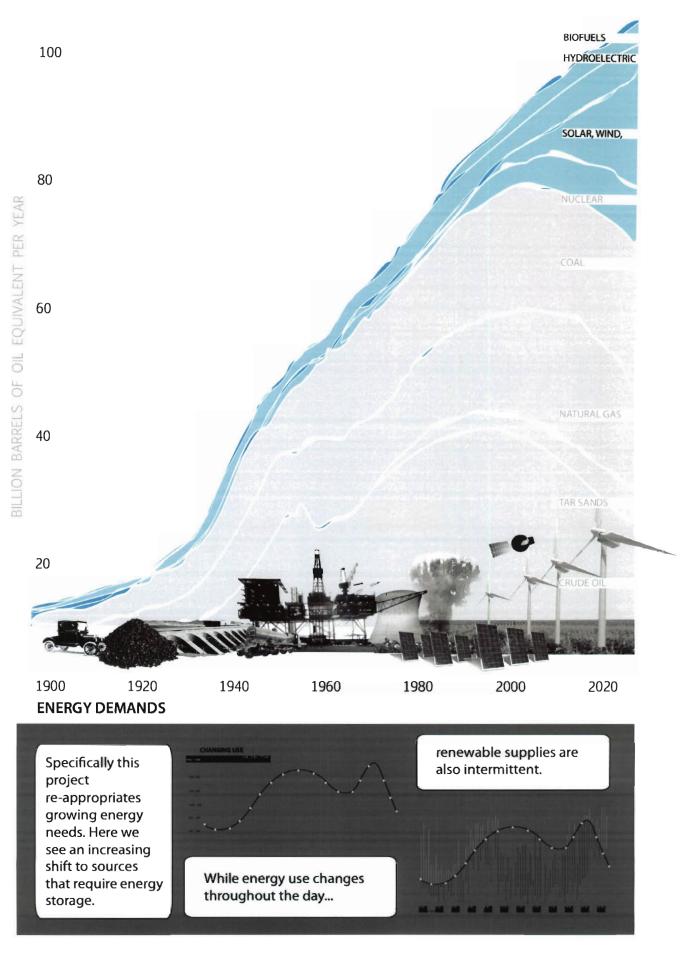
The discipline of architecture is becoming (arguably) subsumed by sustainability. With standards of LEED...



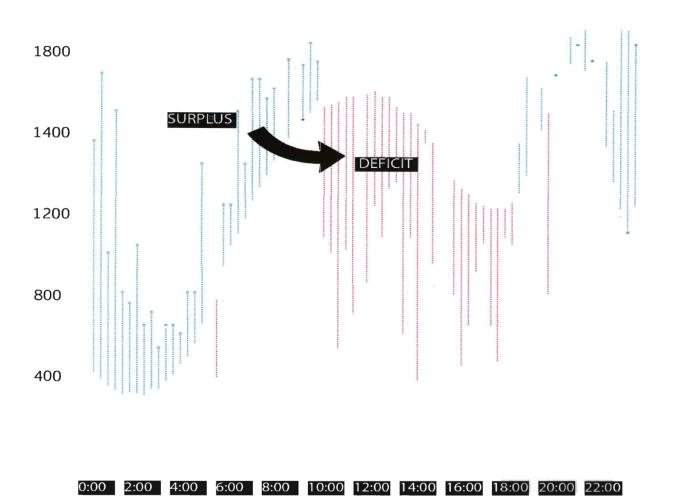
and newer theories of Ecological Urbanism - the sustainable agenda responds to demands with increased efficiency.



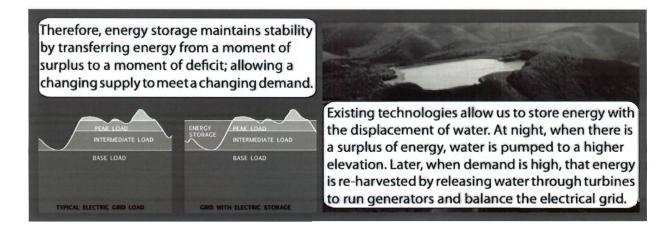


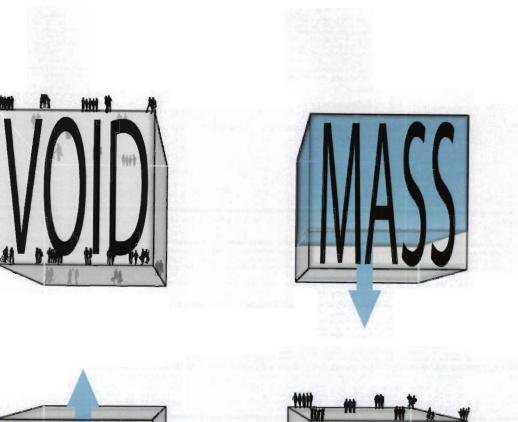


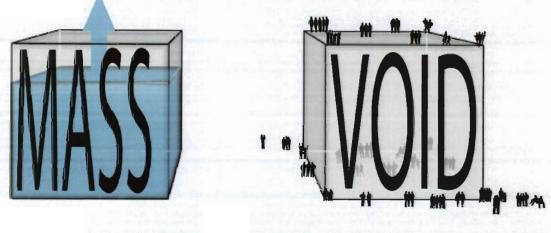
ENERGY STORAGE CASE STUDY//TEXAS WIND FARM




TIME OF DAY



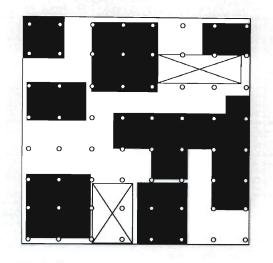




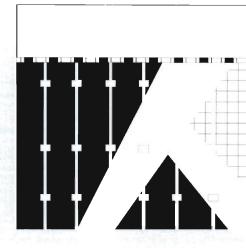









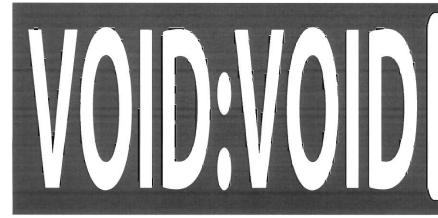
VOID:MASS BIBLIOTEQUE NATIONAL OMA



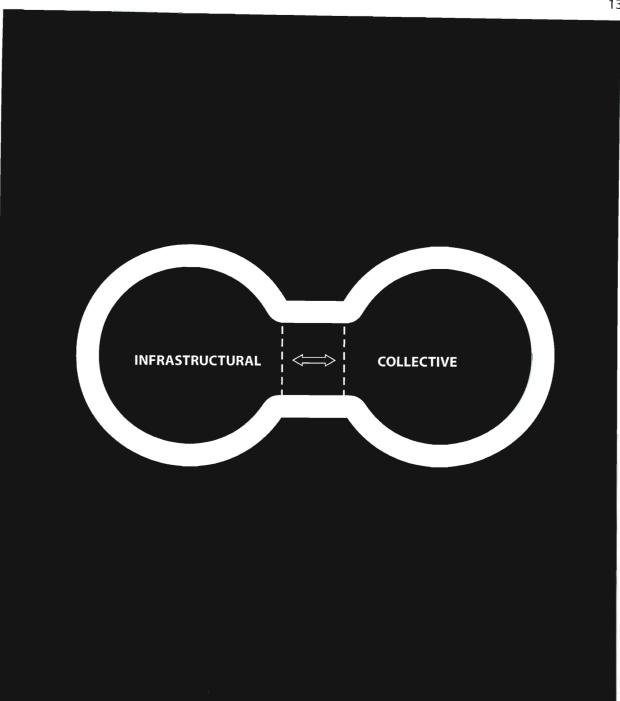
Typologically, architecture has taken two dominant approaches to the void. 1) MASS: VOID Condition - (Where we design a series of solids, and the void is residual) 2) or the VOID: MASS Condition (Where we design a series of voids, encased by a solid).

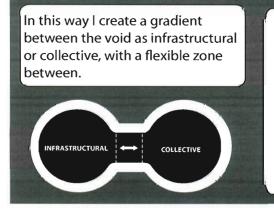







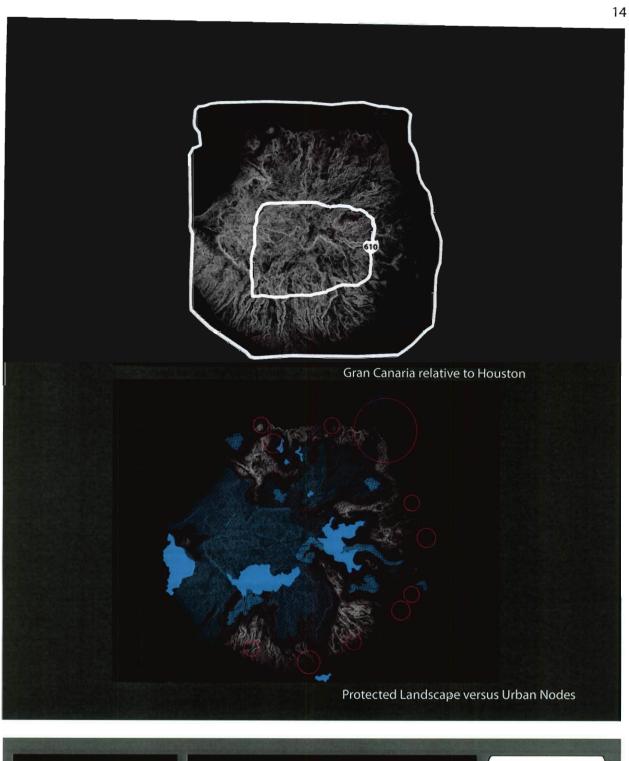
But if both infrastructure and collectivity, privilege the void....What if we design only voids? The Void:Void condition is a matrix of containers some filled with water and others with people.






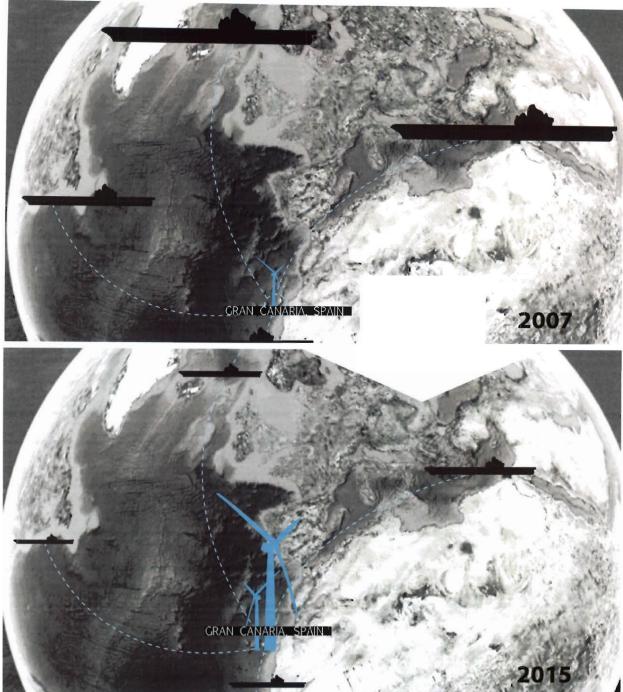
Displacement occurs: as one void appropriates the other -when either collective. or infrastructural demands are greater. Here the solid only exist as a thickened contour defining voids.









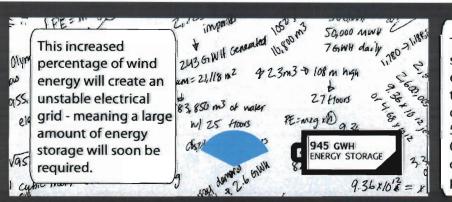
With 2 million inhabitants... and a much larger touristpopulation of 12 million annually - the city's energy needs change frequently.



And because the island is geographically isolated, it relies almost exclusively on theimportation of petroleum. However, to meet mandates of the European Union, the city will need to drastically increase its wind generation (from approximately 10-45% of its total capacity).







To give a sense of scale, that amount of energy is equivalent to displacing 500,000 cubic meters of water, 50 m above ground. Or approximately 42 olympic swimming pools each day.



Can a void...


be form?



Although the site was once a node of collectivity... I could flood it. Energy demands will determine the buildings overall mass.

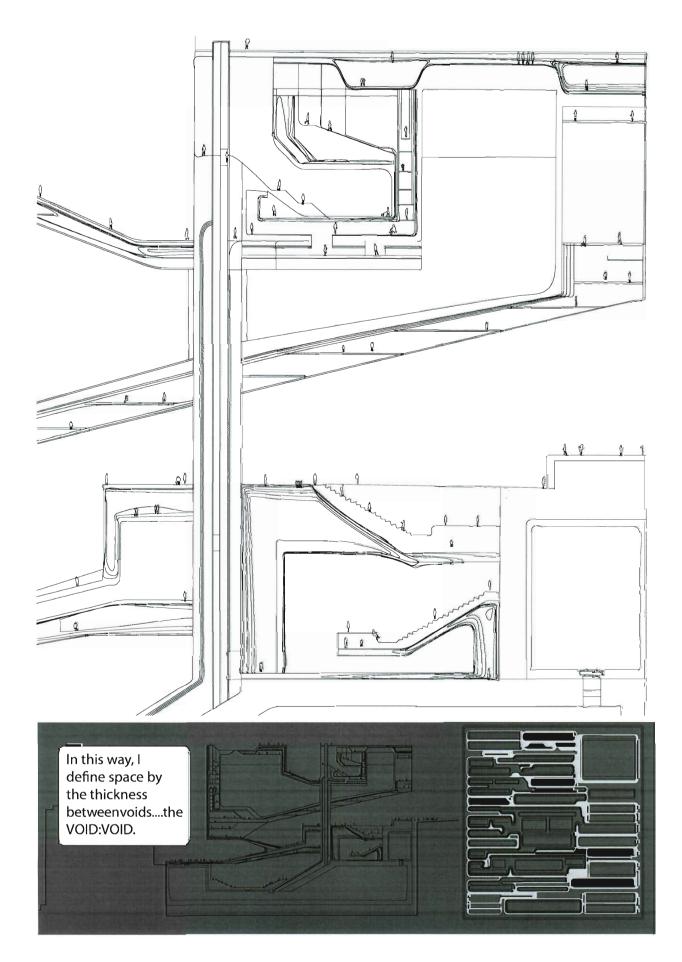


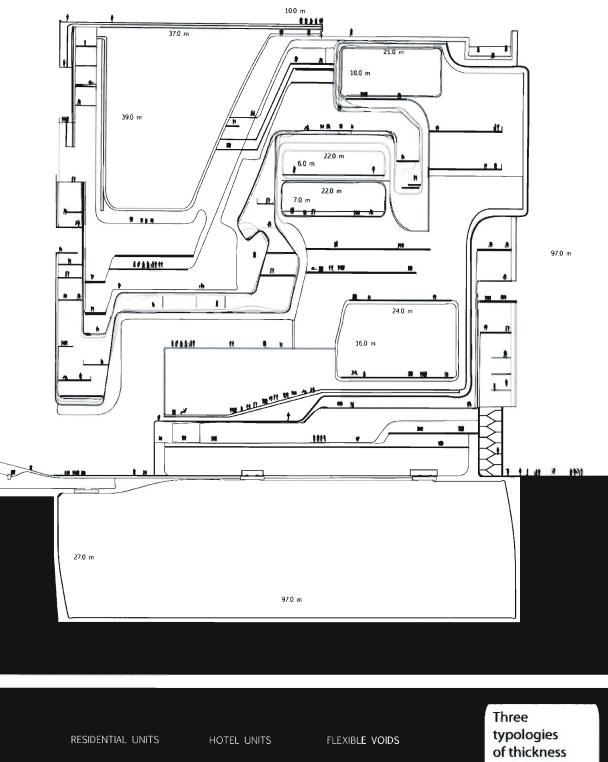




And at other times are flooded with water.

	utdoor event space
commercia	
restaurant	dining space
university	temporary exhibition
library	eading rooms
auditorium convention center co	avant parking



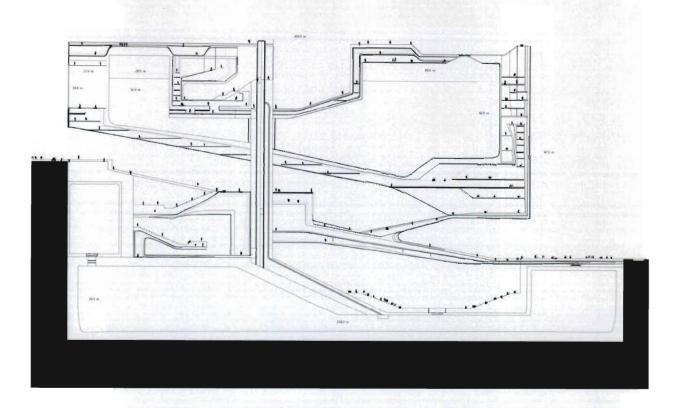



C·T

INFRASTRUCTURAL

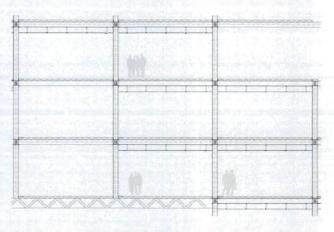
COLLECTIVE

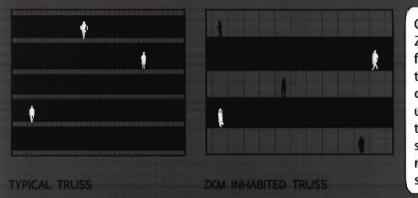
Inree typologies of thickness are used depending on adjacencies. The thickness of units generates a structural grid.



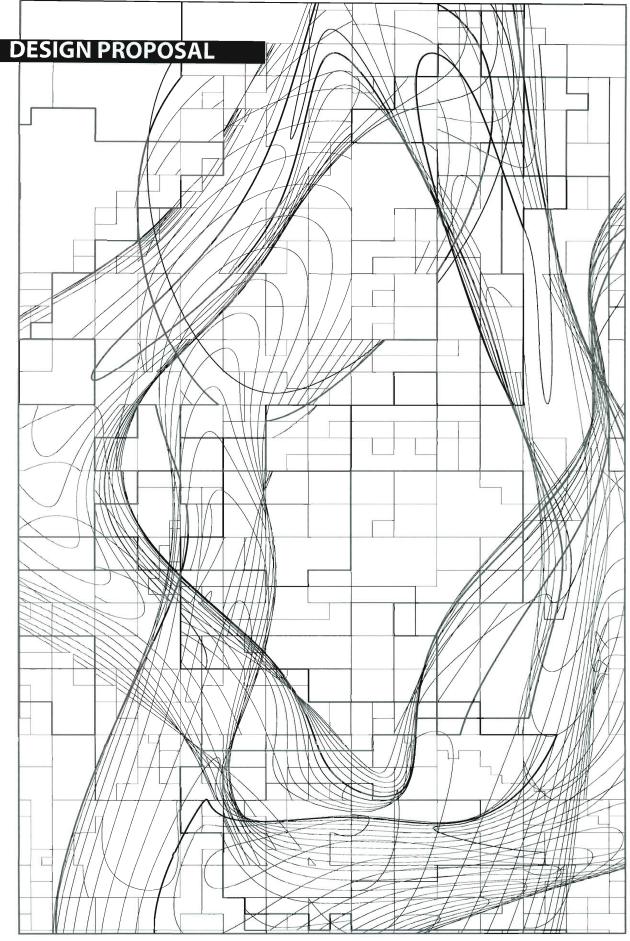






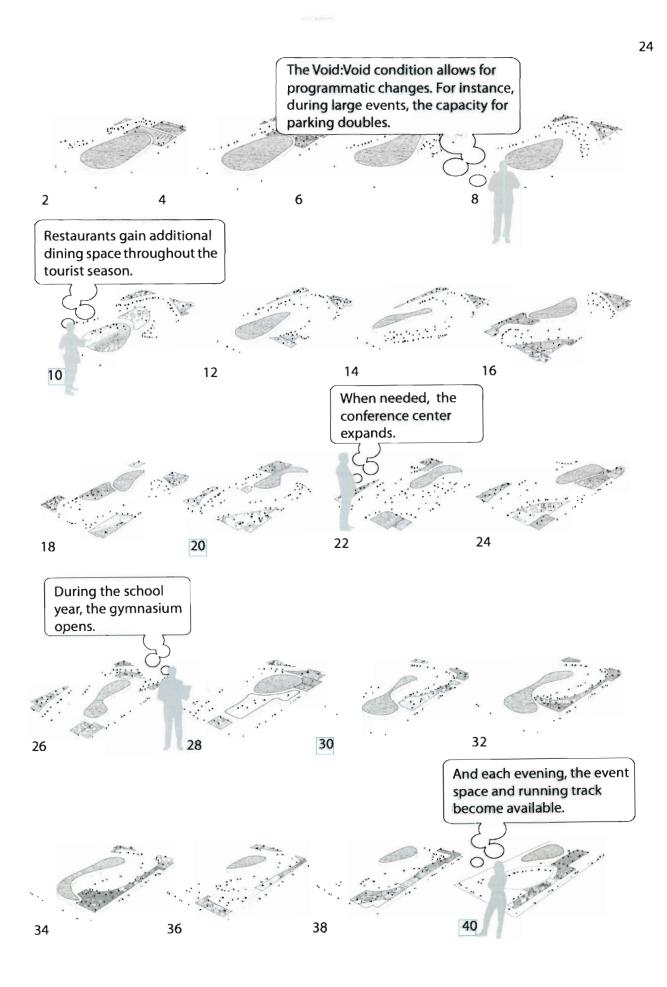



Other projects like OMA's ZKM inhabit the truss to allow for wider spans. However this creates a binary spatial condition. The Void:Void uses the thickness of units to establish a vierendell structural logic that allows for more dynamic and volumetric spaces.




PLAN COMPOSITE


23








section detail - Farmers Market and University




section detail - Housing and Generators



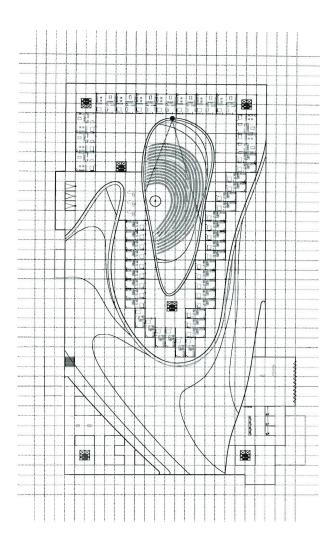
section detail - recreational pools



section detail - recreational fields, brothel, day care




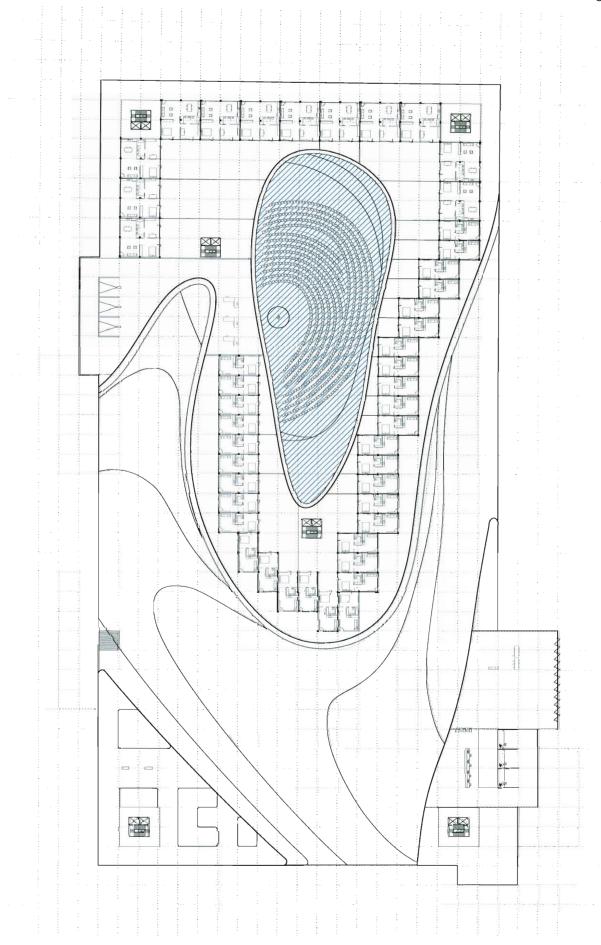
section detail - parking and convention center



00:00


As energy demands change throughout the day, the appropriation of voids by either water or people is calibrated. For Instance, as water is pumped into storage tanks at night, the opacity of the building changes and residential units gain have temporary privacy.





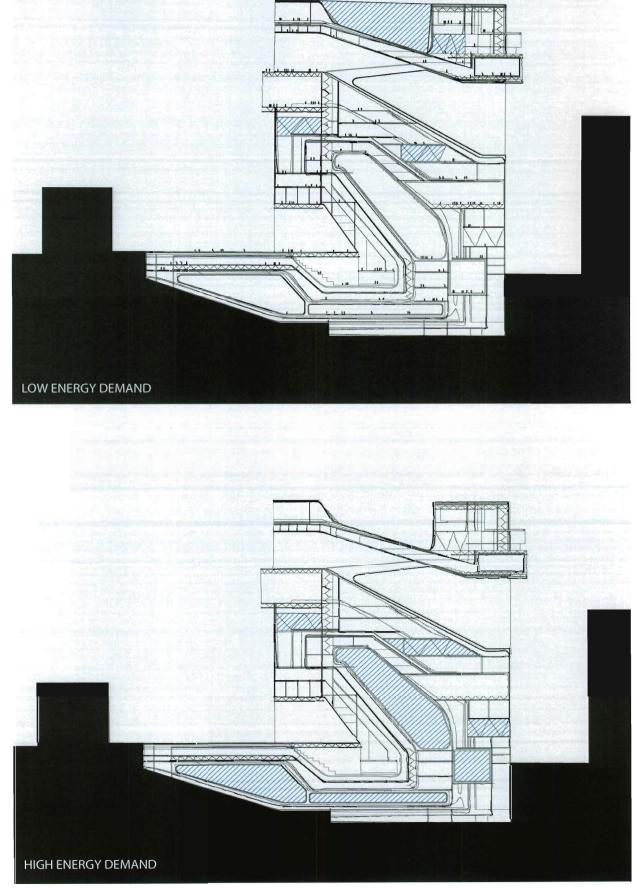
32

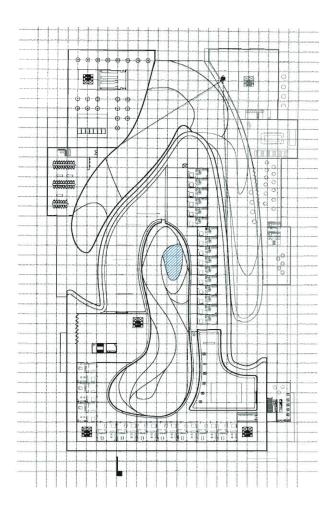
+ 10



view from residential unit into infrastructural void

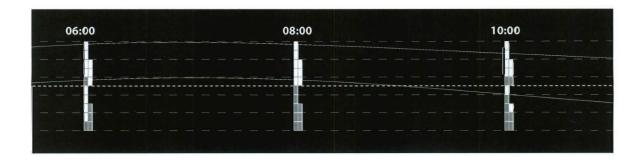
residential units

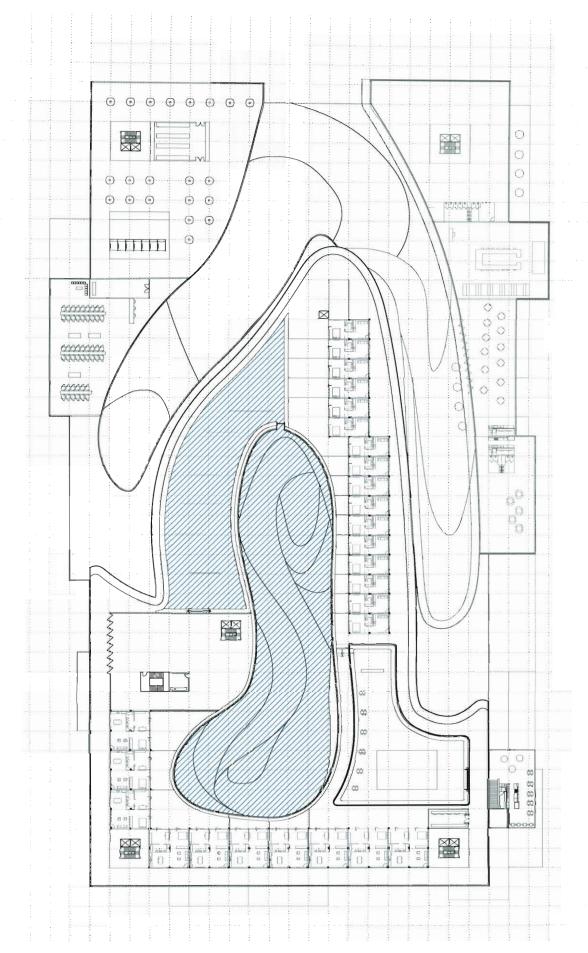





08:00

Ratherthansoild/void, theVOID:VOIDdefines space by thickness. Whereas infrastructure and collectivity privilege the void, thickness is reserved for hotel and residential units. Therefore close adjacencies exist between private and public space.

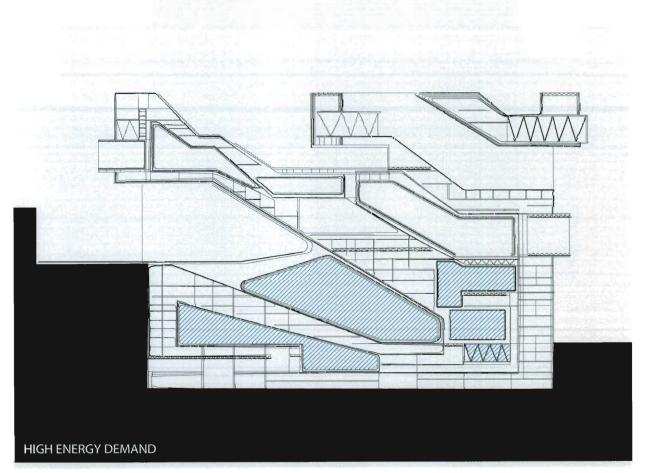


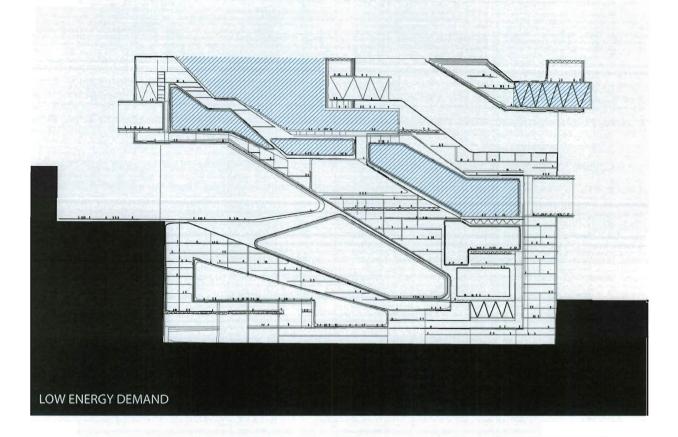


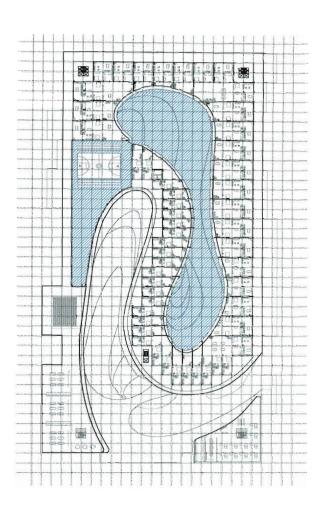
36



view from residential unit into collective void




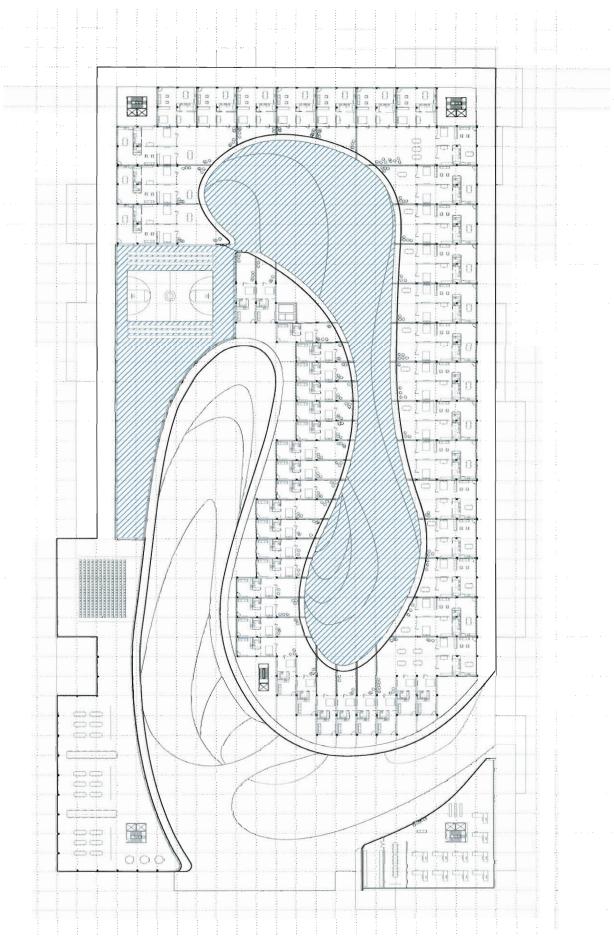




16:00

The displacement of water responds to an infrastructural demand. However, this project leverages that demand to create ephemeral and atmospheric conditions within the building. In the evening, when energy demands are highest, water is collected in the Southern plaza to create a reflection pool and supply recreational fountains.

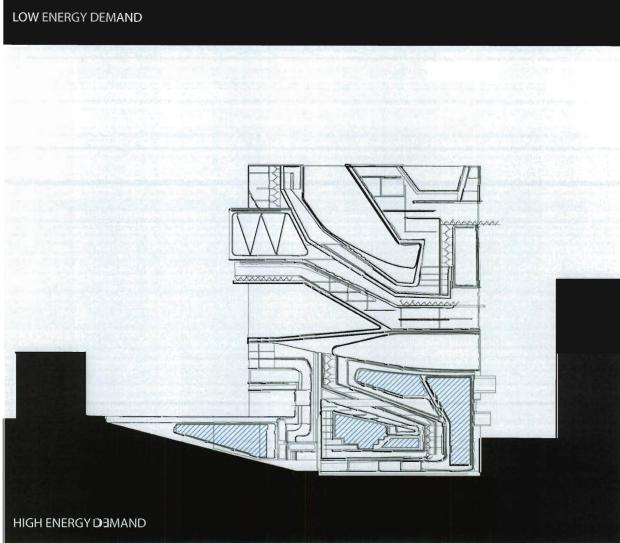


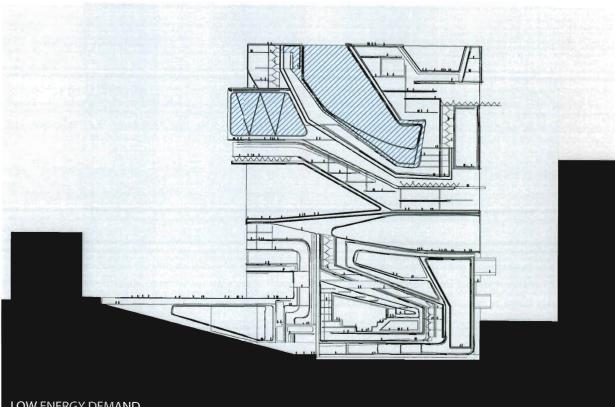


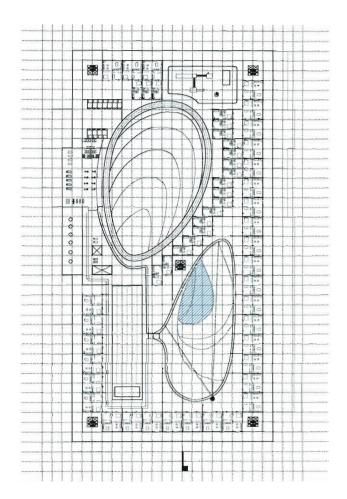
+ 30



reflection pool - south plaza

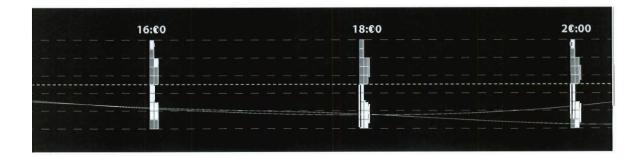


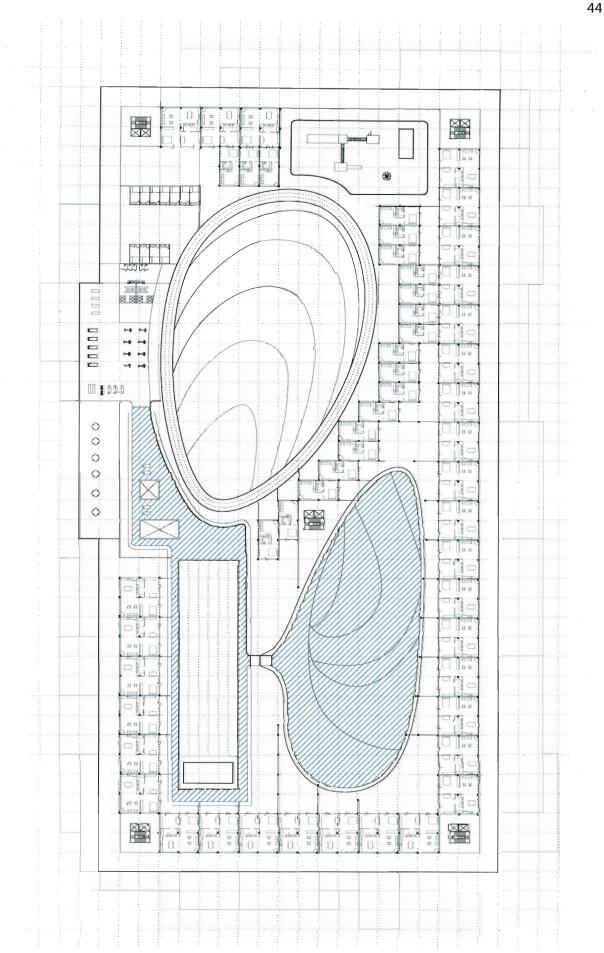





50:00

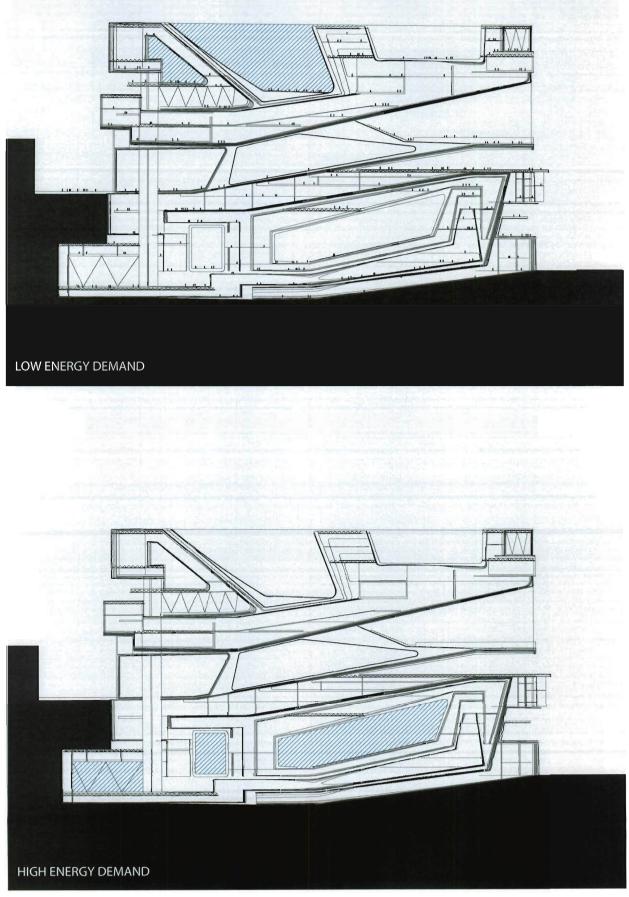
The VOID:VOID condition allows for the daily and seasonal flexibility of spaces. In the evenings, the rooftop event space opens for concerts and performances.

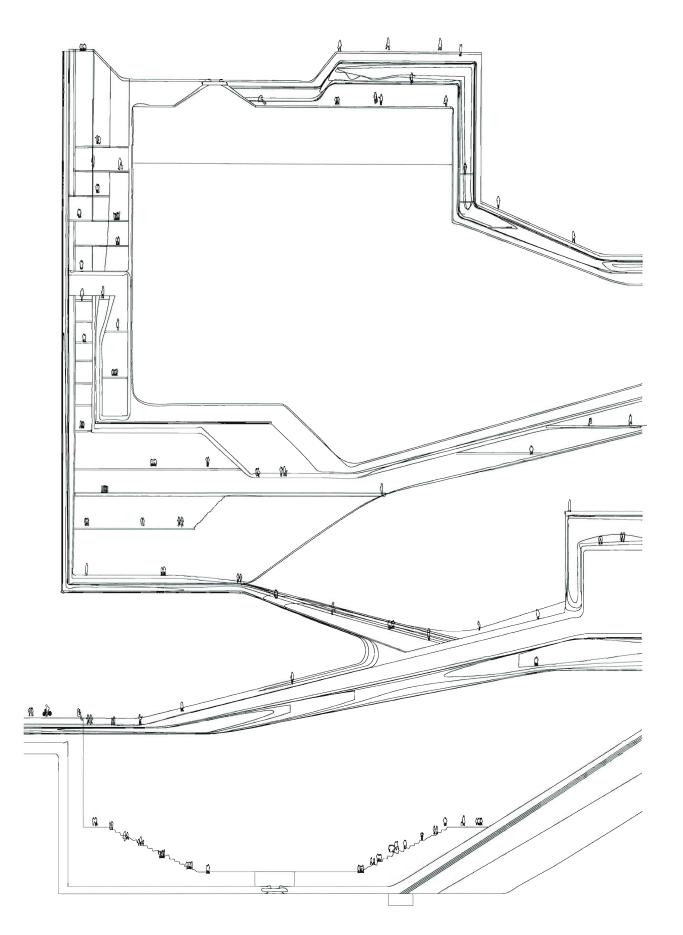




+ 40








section diagram detail



void as object


PRESENTATION



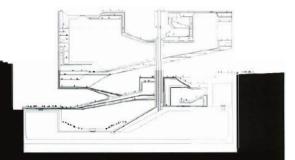
DISPLACEMENT ECOLOGIES BRANTLEY HIGHFILL









fitness cente	arboretum	
Harmy	courte (and and a
oyster bar medical	farmers market	event center
bowling laundr	cafe	
stabels	convention	400000
restaurants nursery baar	university classrooms	300000 200000 generators
sanctuary fossil museum	temporary exhibition	00000
studios	photography studio	500000
retail	theater	planetarium
community garden	Tashion exhibition	00000
parking urban beach	vent parking	100000

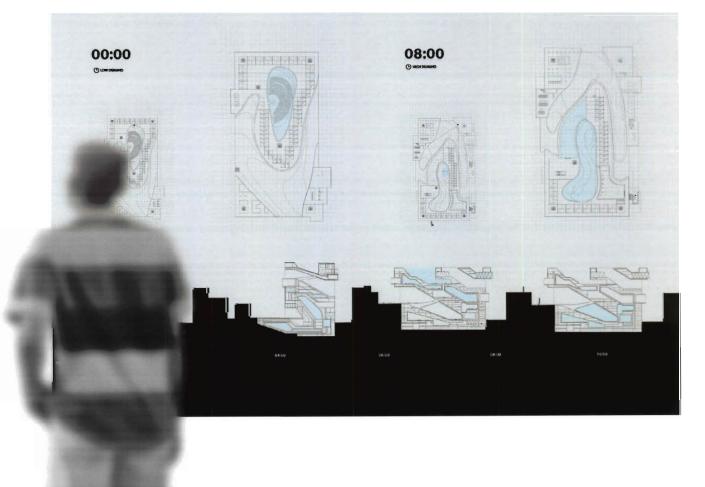


PRESENTATION BOARDS 3-4










53







ORAL DEFENSE PHOTOGRAPHS

PHYSICAL MODELS

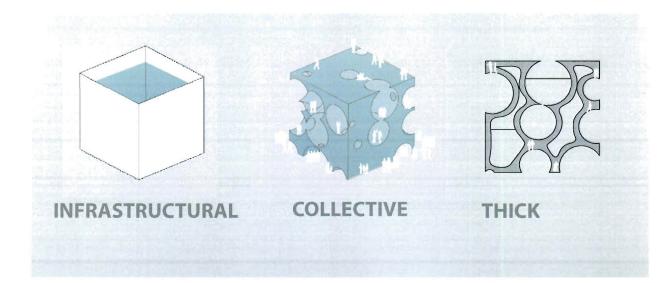





PLEXI MODEL




PLASTER CONCEPT MODELS - VOID: VOID







PLEXI MODEL - PLANS




THICKNESS ILLUSTRATION




PHOTOGRAPHS - GRAN CANARIA SITE VISIT



SITE PHOTOGRAPHS



DISPLACEMENT MAPPING



LAS PALMAS - TOPOGRAPHY MAPPING

Allen, Stan. Points + Lines Diagrams and Projects for the City. New York, NY: Princeton Architectural, [20]. Print.

Blight, Geoffrey. Assessing Loads on Silos and Other Bulk Storage Structures: Research Applied to Practice. London: Taylor & Francis., 2006. Print

Bright, Deborah. "The Machine in the Garden Revisited". in Art Journal Summer (vol. 52, 1992.) Env. Design N81.C6

Burns, J. Carol. "High-Performance Sites" in Burns, Carol, J., Kahn Andrea" Site Matters. Design Concepts, Histories and Strategies. New York: Routledge (2005)297-310

Carta, J.A and Bueno C,"Wind powered pumped hydro storage systems, a means of increasing the penetration of renewable energy in the Canary Islands" Renewable and Sustainable Energy Reviews, 2004

CASE: Toyo Ito : Sendai Mediatheque. United States: HARVARD GRAD SCH DESIGN, 2002. Print.

Corner, James." Terra Fluxus" in The Landscape Urbanism Reader Charles Waldheim, editor. in The LandscapeUrbanismReader.PrincetonArchitectural Press(2006) 21-33.

Eyres, D. J. Ship Construction / Eyres, D J. 1988. Oxford: Butterworth-Heinemann, 1988. Print. Frampton, K. "Toward an Urban Landscape" Columbia Documents Volume 4 Columbia Documents of Architecture and Theory: D(1995) 83-93.

Khaligh, Alireza, and Omer C. . Onar. Energy Harvesting: Solar, Wind, and Ocean Energy Conversion Systems. Boca Raton, FL: CRC, 2010. Print.

Koolhaas, Rem. "Whatever Happened to Urbanism" in S, M, L, XL: O.M.A., Rem Koolhaas, Bruce Mau, 1995

Kwinter, Sanford and Umberto Boccioni. Landscapes of Change: Boccioni's "Stati d'animo" as a General

. architecture and landscape can appropriate the utility and serviceability of infrastructure. One could imagine landscape/ architectural projects conceived as functional infrastructures, ecological machines that process and perform, public spaces that literally work"

BIBLIOGRAPHY

Urbanism Reader.

Reed, 'Public Works Infrastructures, Ecologies, Practices,' in The Landscape





Theory of Models. Assemblage, No. 19 (Dec., 1992), pp. 50-65

Leupen, Bernard, René Heijne, and Jasper Van. Zwol. Time-based Architecture. Rotterdam: 010, 2005. Print.

Mostafavi, Mohsen, and Gareth Doherty. Ecological Urbanism. Baden, Switzerland: Lars Müller, 2010. Print.

Sanks, Robert L. Pumping Station Design. Boston: Butterworth-Heinemann, 1998. Print.

Somol, R.E." Urbanism without Architects" in Allen, Stan Points + Lines, Diagrams and Projects for the City. New York: Princeton Architectural Press(1999)137-143 Env. Design

Strang, Gary. "Infrastructure as Landscape." in Simon Swaffield. Theory in Landscape Architecture. Philadelphia: University of Pennsylvania Press. (2002) 220-226.

Water Transmission and Distribution. Denver, CO: American Water Works Association, 2003. Print.

Zaera, Alejandro, Farshid Moussavi, and Albert Ferré. The Yokohama Project. Barcelona: Actar, 2002. Print.







Richard Box

commercial restaurant university

commercial market

iniversity mass more

commercial market dining space

niversity man rooms

and the second second